

Scale: 1/8"=1'-0"

LEGAL DESCRIPTION

PROPERTY ADDRESS

110 W. ELSMERE PL. SAN ANTONIO, TEXAS 78012

BEING THE WEST 7.5 FEET OF LOT 75 ALL OF LOTS 76, 77, 78 & 79 BLOCK 2 OF NCB 6382 OF MONTA VISTA IN THE CITY OF SAN ANTONIO BEXAR COUNTY, TEXAS 78012

|--|

	EXISTINC TODOCDADLW	7		
· · · · · · · · · · · ·		РНҮ		
	EXISTING TOPOGRAPHY PROPOSED TOPOGRAPH ABANDONED TOPOGRA	Y		
			P-1 CONCRETE P-2 GRAVEL P-3 BRICK (RE-USE EXISTING BRICK) W-1 STONE WALL (RE-USE EXISTING STORE) - ELECTRICAL LINE - SEWER LINE - WATER LINE - PROPERTY LINE	DNE)



 \square

 \triangleleft

Ζ

 \bigcirc

 \frown

 \bigcirc

X

В.

C


 \square

S

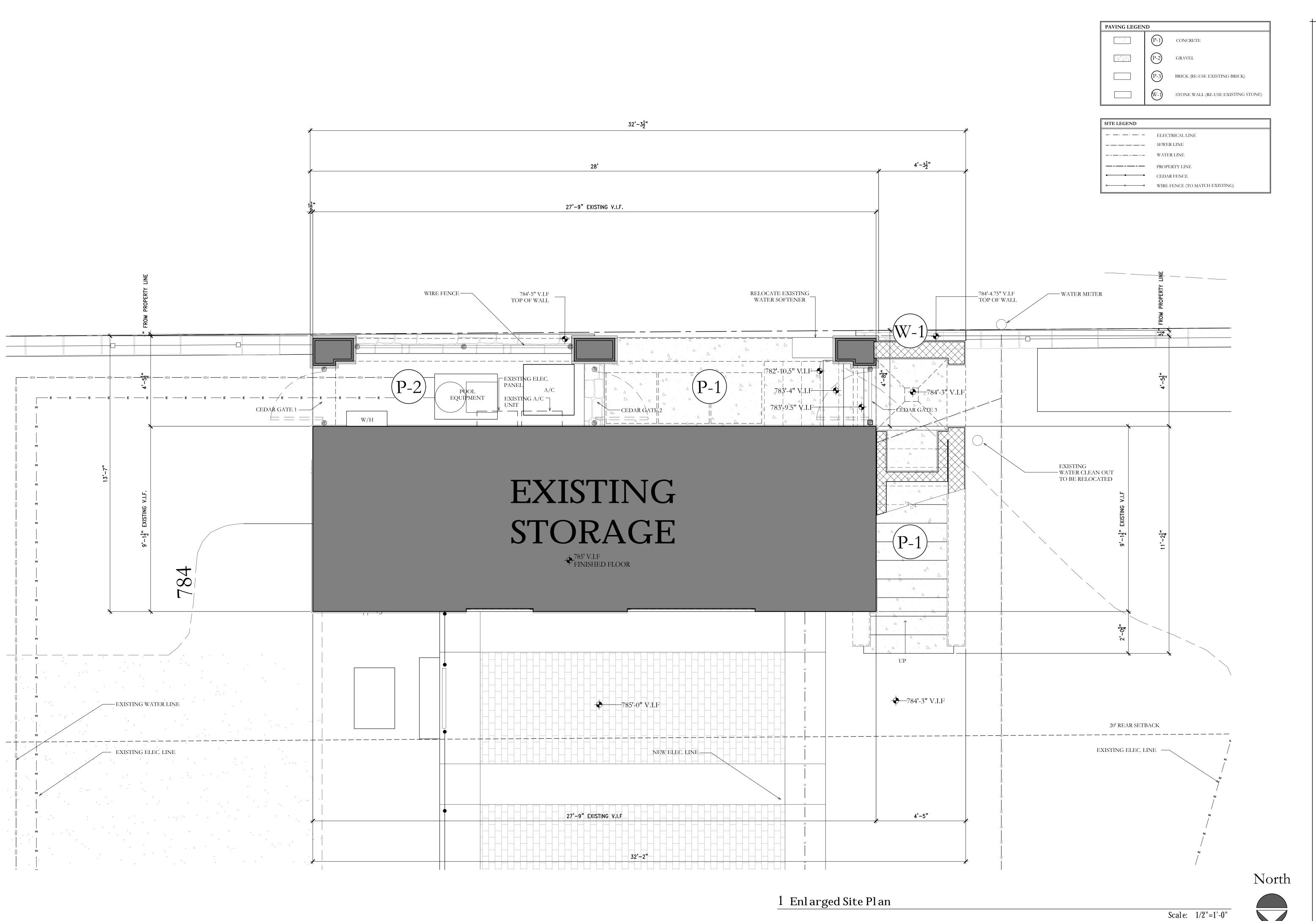
Т


C

Ц \triangleleft



North





NO REPRODUCTION, MODIFICATION, OR DISTRIBUTION OF THERE PLANS OR CONSTRICTION OF THE WORKS DEPICTEE HERIN IS AUTHORIZED WITHOUT A WRITTEN LICENSE AGREEMENT FROM DON B. MCDONALD.

 \checkmark

Ζ

 \bigcirc

 \frown

 \subseteq

Β. $\overline{}$

 \frown

S

T

A B G

C